

ancy Free Walks point your feet on a new path

on a new path

## **Blackheath and Shamley Green**

Distance: 14 km=9 miles

Region: Surrey

Author: Schwebefuss

easy walking with one climb Date written: 27-jun-2009

Date revised: 4-mar-2020

Last update: 24-feb-2024

Refreshments: Blackheath, Shamley Green

Map: Explorer 145 (Guildford) but the maps in this guide should be sufficient

Problems, changes? We depend on your feedback: feedback@fancyfreewalks.org

Public rights are restricted to printing, copying or distributing this document exactly as seen here, complete and without any cutting or editing. See Principles on main webpage.

Villages, heath, woodland, views, folly tower, nature reserve, old railway

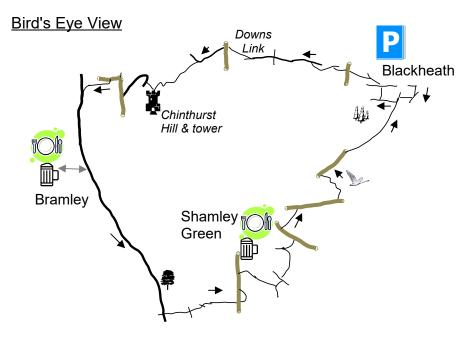
## In Brief

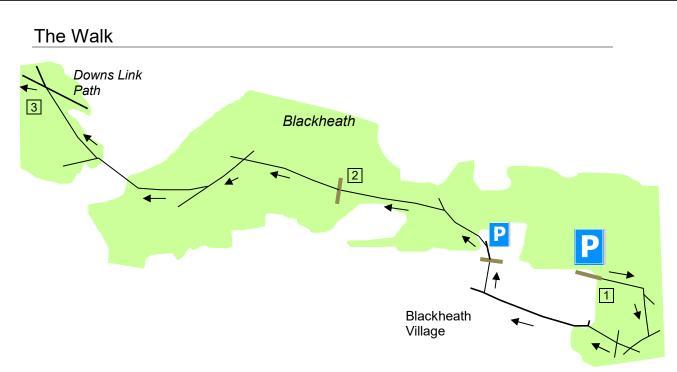
This fine walk in the Surrey Hills takes you from wilderness to the very best of civilisation and back to wilderness. It has many twists that will delight and surprise.



There is very little mud, except of course after a spell of rain, so walking shoes are adequate in dry conditions. In summer there are nettles and brambles along the paths so short trousers are not practical. The walk seems fine for your dog.

The walk begins at the free **Blackheath car park**, grid ref TQ034462, postcode GU4 8RB, www.w3w.co/marathon.toffee.earpiece. For more details see at the end of this text ( $\rightarrow$  Getting There).





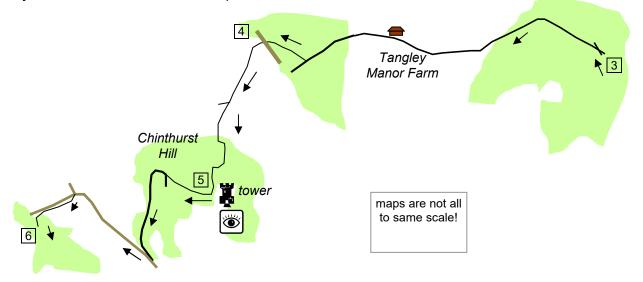
This walk starts with a quick view of the village and a short cut, avoiding the main paths, so as to give you an idea of the delicate beauty of Blackheath. Go to the far end of the car park where there is a noticeboard beyond the car park fence, but before you reach the fence, turn full **right** through another gap in the fence and immediately fork **right** on a narrow path through the dark pines. In about 40m at an oblique T-junction veer **right**. In about 15m, when you meet a broader track, turn **right** on a narrow path by a blank post, heading towards some houses. Continue over another crossing path and join a wide track coming from the right that runs between houses on the right and a cricket pitch on the left. After *Cricket Cottage* and its safety nets (in season) and after passing the end of the cricket pitch, go another 40m and, just after a small red tile-hung house, take a narrow path **right** between fences, reaching a road.

Cross the road to the old *Villagers* pub, now converted to housing (2021), into its car park. In just 10m, take a bridleway on the left marked by a fingerpost. In about 50m, fork left at a blue post, staying on the main path. You pass a house on the left and eventually reach a road. Cross the road, a fraction right, to a signposted bridleway opposite leading out onto the open heath. In 150m, at a crossing path with a 3-way fingerpost, turn left on a bridleway. In 40m, you come to a fork marked by blue-topped posts on two sides. Take the right fork, staying in the open terrain and avoiding the woods on the left. After a short trek through bracken, you reach a junction with more blue-topped posts and a metal gate. Take the narrow path to the right of the gate. The path meets the broad Downs Link Path (DLP).

3 See map overleaf. Fork left by a wire fence to join the DLP. After an easy stretch\* that gradually descends between meadows and woodland, with fine views ahead to St Martha's Hill and its church, you pass the historic *Great Tangley Manor* (tastefully converted for homes in 2018). Here, keep straight ahead, avoiding all side tracks. The track becomes tarmac, passes a low house *The Lodge* on the left and runs through Wonersh Common. Only about 50m before a busy road visible ahead, turn **right** by a blue marker arrow on a narrow path through the undergrowth. (The arrow points straight ahead, which is also good, but not the more nifty route used here.) The path leads down to a main road, the A248.

1

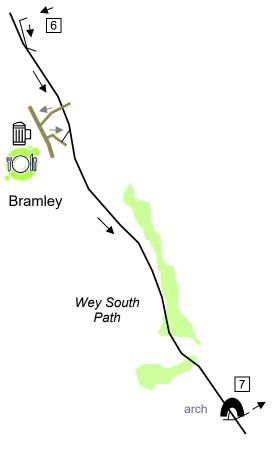
Cross the main road between two wooden posts to continue on the DLP on a broad path. On your left you can glimpse the Chinthurst Hill car park. In 300m you meet a junction with a 2-way fingerpost indicating right for the DLP. Continue straight on here, thus leaving the DLP, passing signs for the *Chinthurst Hill Nature Reserve* and *The Tower*. This path will lead you to the top of Chinthurst Hill. Keep going upwards wherever you see steps or a sign for the Tower, or an upward gradient, or a swing gate, until finally you reach the tower at the top.

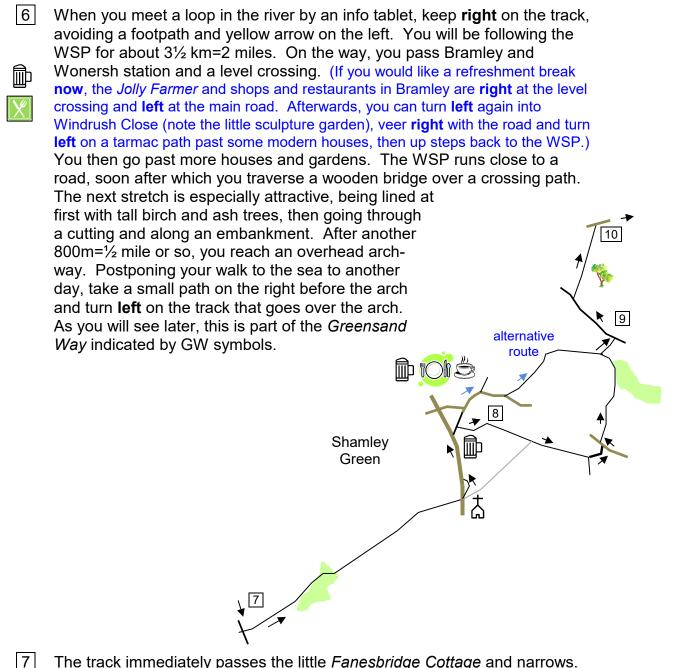


Chinthurst hill is a peaceful spot. The tower is a stone folly built in the 1930s, now a Grade II listed building. There are great views from the summit north (where the foliage permits) to Guildford, St Martha's Hill and the North Downs and south to Blackheath and Hascombe Hill (all visited on other walks on this site).

After taking in the views southerly from the tower, turn about, go past the tower (on either side) and, after continuing for a short distance in the same direction, pick up a downward path into the woodland behind the tower, bearing **left**. Go over a crossing path, bearing **right**, and keep going downhill, being joined by several paths as you go. Finally, your path takes you through a wooden swing gate and down steps to a hairpin in a tarmac drive, which is private but with pedestrian access. Follow the drive downhill as far as the gatehouse and turn sharp right on Chinthurst Lane. Follow the lane past Chinthurst Hill Farm, Hill Cottage and other residences. At a junction opposite Southlands, take a road on the left, thus rejoining the DLP. Almost immediately take a footpath **left** running parallel to the road past houses. Before a bridge over the dismantled railway, fork left and keep right to cross the smaller "turnover bridge" (which allowed the horse to switch banks without the need to unfasten the rope) over the old dry canal and turn left again following the course of the dismantled railway. This is a popular walking route occupying much of the Wey South Path (WSP) which runs along the River Wey and then down to the Arun River, a lost link to the sea.

5





The track immediately passes the little *Fanesbridge Cottage* and narrows. (At a fork you can take the fenced-in left fork *or* the parallel right fork in the meadow, because they promptly re-join.) Soon you go over a stream via a concrete bridge later through a wooden gate and, a fraction to the right, over a tarmac driveway. Your path runs between fields\* and crosses a driveway to a farm, finally reaching a small car park and the road at Plonks Hill. (\* In 2023: the flooding of past years is much improved and the route is more soild underfoot, making the old winter detour unnecessary; but you need to keep to the path.) Go straight over the road into the churchyard of Christ Church, Ignoring a footpath straight ahead, turn **left** through the churchyard and take the path past the little Church Room and out through a small metal gate, then **right** on the road into the village of Shamley Green. The *Brick-layers Arms* pub is on the right. You need to come back to this south side of the Green after visiting the village.



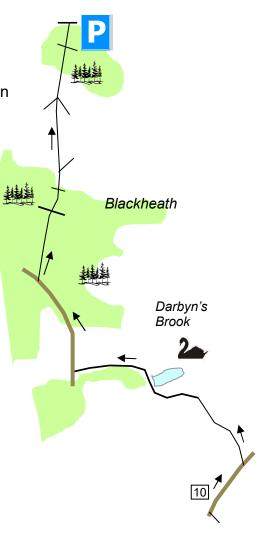
Ö

Shamley Green delights the visitor with its many old listed timber framed buildings surrounding the large village green. There is a village store in the centre. The "Bricklayers" specialises in budget Sunday roasts. The "Red Lion" gastro-pub, a little further along on the right, described by walkers as "friendly" with "good service", has a promising menu and is a good vantage point to watch a cricket match. The neighbouring "Speckledy Hen" café / deli sells sandwiches and homemade cakes. The Virgin boss Sir Richard Branson was born in this village and spent his childhood here.

After the *Bricklayers Arms*, turn **right** along the gravel drive on the south side of the Green past houses and take a narrow footpath between Summer Meadow and Mellow House. (This narrow path had become neglected, although 2014-2020 it was cleared. It had badly waterlogged middle sections in winter 2020-21 and in 2024 was badly affected again with holly encroaching. The following is an alternative route: Continue to the corner of the Green and take Woodhill Lane, passing Barn Cottage. As the lane bends right, ignore a narrow footpath on the left. At the next bend, leave the lane by forking left on a concrete drive marked Shamley Wood Estate. Just before the iron gates, go right over a stile and follow a parallel path. Turn right with the fence and take the path over a stile and into a holly wood. On leaving the wood, continue through bracken and brambles, ignoring a metal gate on the right, to reach a 3-way junction with fingerpost. Turn **left** here uphill. Resume at "(\*)" below.) Note the sculpture in front of the house on the left. The path runs between fences and through a gate up the left side of a field, past a swing gate and continues with another field on the right. Keep ahead now, following a new fingerpost, on a lovely horse chestnut avenue. You are back on the Greensand Way but only for a brief stretch. At the end of the avenue, leave the GW by bearing left downhill past more half-timbered farm

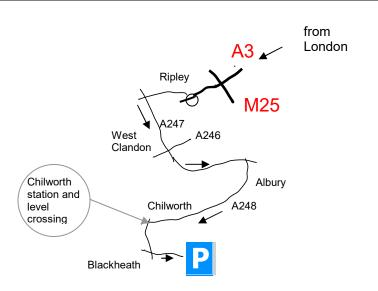
buildings and past the house and garden of *Reel Hall*. Turn **left** at the road and in 20m turn **right** up a sunken bridleway *Dibdene Lane* with a seasonal show of bluebells. Near the top, at a 3-way junction, take the path uphill to the **right**. (\*) The path reaches a T-junction at a farm. Turn **left** here on a wide sandy track. *Soon there are great views across to Blackheath*.

9 Continue on the sandy path for 200m, passing the entrance to a spruced-up farm on your left, until the path bends round to the left. Look for two gates on the right. Take the straight footpath here on the **right**, marked with a yellow arrow, downhill between the two gates. Despite the new (2021) tall wire fence on your right, it is a pleasant route because of the birches and tall slender sessile oaks (rarer than common oaks) and the views in all directions. On Ö meeting the tarmacked Green Lane, turn **right**. In about  $400m=\frac{1}{4}$  mile, at the top of a rise, by a metal gate, turn **left** on a marked footpath. The path meets a tarmac drive and zigzags past several properties one of which has a wind vane with a figure of a swan, which is thematic of this neighbourhood known as Darbyn's Brook. Soon you pass between the lakes. The upper lake usually has resident black swans. Later you pass a colourful sculpted "cow". Where the drive finally reaches the tarmacked Littleford Lane, turn right on it.



**10** See map on previous page. Uphill, about 150m after *Hallams Farmhouse*, just as you begin to cross diagonally under a triple overhead wire, look for a gap in the bank on the right. This is very easy to miss! Turn right here on an unmarked path running between banks taking you back onto the translucently beautiful Blackheath. Your finishing point is dead straight on from here. Your path goes over a gravel drive and a crossing path with a wooden barrier and clearing on your right. Keep straight on ignoring all side paths, rising up through dense gorse and heather past *Jo's seat*. Your path is now joined at a junction by two tracks coming from the right and the left. It then crosses several paths and continues dead straight ahead through pines to the point where you finally see the car park where the walk began.

## Getting there



By car: Park in the **Blackheath** car park. To get there from the London area, take the A3 and, after crossing the M25, exit at a sign for *Ripley*. Take the B2215, signposted Woking, through Ripley and, 2 miles=3 km after the village, turn **left** at a roundabout on the A247 signposted West Clandon. After 2 miles=3 km, pass West Clandon Church and the entrance to Clandon Park and cross straight over the A246 dual carriageway, signposted Dorking. Pass the car park for Newlands Corner. There are terrific views on the right. After the road (Shere Road) becomes a dual carriageway, slip into the right lane and take the A248 right, signposted Godalming and Albury. Follow the winding road through Victorian Albury village and through the more 20<sup>th</sup>-century Chilworth. Look out for the British Rail symbol on the left marking Chilworth Station and turn left here into a narrow road over a level crossing, signposted Blackheath. Follow the narrow road for just over ½ mile=1 km down to a crossroads. Turn **left** here by the famous three-choice fingerpost and go to the end of the road where there is a free car park.

By bus: nos. 503 or 523 from Guildford or Godalming. Check the timetables.

fancy more free walks? www.fancyfreewalks.org