on a new path

## Compton, Surrey: The Withies Inn (pub walk) **Watts Gallery and Chapel**

Distance:  $4\frac{1}{2}$  km= $2\frac{3}{4}$  miles (including 5 small excursions) easy walking

Region: Surrey Date written: 28-aug-2011

Authors: Schwebefuss, Mousshaine Date revised: 23-jan-2016

Map: 145 (Guildford) Last update: 7-may-2022

but the map in this guide should be sufficient

Problems, changes? We depend on your feedback: feedback@fancyfreewalks.org

Public rights are restricted to printing, copying or distributing this document exactly as seen here, complete and without any cutting or editing. See Principles on main webpage.

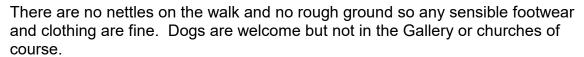
Village, woodland, art gallery, historic places, surprises

## In Brief

This walk is like a five-point treasure hunt but *The Withies Inn* should count as an extra treasure: a 16<sup>th</sup>-century pub/restaurant off the beaten track in the picturesque village of Compton. In good weather, you can sit at a table at the front, or in the privacy of a pergola in the long bowers, with the sound of chickens and rustle of wind in the trees. The Withies has turned out a high-class menu including halibut which is unpriced like a Mayfair objet d'art. There are bar snacks too, but remember this is southwest Surrey. Drinkers should note this is a fine watering hole but it is *not* a mecca for real ales, welcome though Adnams and Greene King may be. The Withies Inn is open every day. By the way, a "withy" is a willow, in case you were wondering; hence the pub sign.

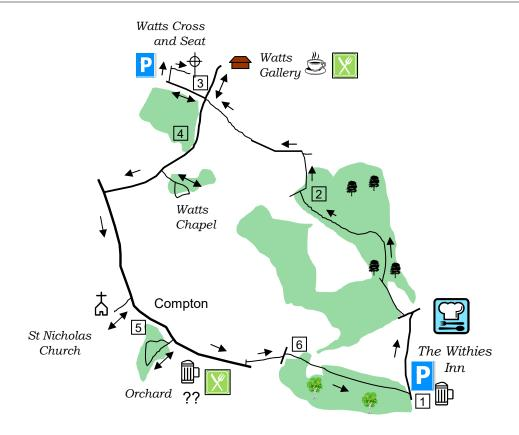
This walk includes an optional visit to the Watts Gallery (entry fee) where there is also a charming café which serves home-made lunches. The pre-Raphaelite Watts Chapel is also on the route.







The walk begins outside the Withies Inn in Compton, near Guildford, postcode GU3 1JA. Park on the roadside. Another possible starting point is the Watts Gallery (or its overflow) car park, **postcode GU3 1DQ**. For more details, see at the end of this text (→ **Getting There**).



- With your back to the pub, turn **right** along the lane. At a road junction, turn sharp **left** and in 10m turn **right** at a signpost on a footpath. After around 100m, the wire fence on your right ends and your path enters a woodland of tall oak trees. Immediately fork **right** here between two oak trees into Bummoor Copse. You are on a narrow but very clear path through this beautiful wood. Keep to the main winding path avoiding all minor turnings off. As you go over a bank, the path widens and bends first left, then right. Eventually you have a green meadow on your left, with the official footpath running beside it. Ignore this path and keep to the Woodland Trail until you reach a T-junction with a footpath beside a wooden fence and grazing for horses. Turn **right** on this path.
- Pollow the path as it elbows left. Just before the next corner, ignore a footpath on the right, go through a large modern kissing-gate and turn left on a concrete path towards the farm. Just before some farm sheds, turn right as indicated and veer left through a small wooden gate. This narrow fenced path eventually takes you out, next to a cottage, to a road. For the Watts Gallery, turn right on the road for 50m

George Frederic Watts was a Victorian painter, famous now for his allegorical works (such as "Hope" and "Fata Morgana") but also hugely successful in his time for his radiant portraits of the rich and famous and their families. He moved to Compton later in his life and built the gallery to house his paintings and sculpture. The Gallery was refurbished thanks to the Lottery Fund and the BBC "Restoration" programme. It is open 11am - 5pm (from 1pm on Sunday and Bank Holidays), closed Monday (except Bank Holidays). The site also houses a photo studio, an "artist in residence", a shop and a café.





- Return to the point where the footpath met the road. Here there is a short excursion. Turn **right** on a tarmac drive and ignore a private right turn. Take the second, turning **right**, a track leading through a gate to an overflow car park used for Gallery visitors. Immediately turn **right** up a new zigzag path into the trees and rhododendrons. Note the decorated tree and the kaleidoscopes. In a short distance, you come to a Celtic Cross and a carved seat. The cross was built at Watts' request, depicting pilgrims, rich and poor. The seat was donated to Mrs Mary Watts in 1934 by the Potters Arts Guild. The path on your left is a series of hairpins leading up to the Watts Studio, in the Watts's original home, Limnerslease, displaying many unfinished canvases and letters, including several of Mrs Watts. (Limnerslease is currently only open to guided tours: ring 01483-813593.) Now retrace your steps back to the road. (There is a short cut through the rhododendrons.)
- Turn **right** and continue along the road passing a round knoll and Coneycroft Farm on your left. Soon you reach a spreading cedar and a gate on the left leading to the Watts Chapel and Cemetery. The chapel is unique and different from anything you may have seen before and absolutely worth the small climb.

The Watts Chapel and Cemetery were designed by G.F. Watts' wife Mary. The interior of the Chapel was moulded and painted in gesso (felt dipped in a mixture of plaster and glue) in Mary's Studio by a team of craftsmen. The cemetery contains the graves of the Watts and several local artists who assisted with the building. The writer Aldous Huxley, of "Brave New World" fame, is also buried here (see the "Puttenham and the Welcome Woods" walk in this series).



Continue along the road, finally reaching the main road, and turn **left** through the village of Compton.

Compton goes back to Saxon times, the name indicating a farmstead ("tun") in a hollow between hills ("cwm"). As you walk through, you have a strong feeling of soul and community stretching back the four hundred or so years of many of these venerable houses. Compton and its church were one of the places that the pilgrims visited on their way to Canterbury. Perhaps the only thing that mars the peace is the busy road running through the village.

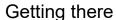
Among the notable houses, you pass *Moors Cottage* (on the right) then *South Cottage* (on the left). Soon on your right is the driveway to the Church of St Nicholas. This is *not* just another village church: it is unique.

St Nicholas church is 500 years older than any of the other buildings in Compton. Inside the church you see Norman pillars and arches carved from chalk found on the nearby Hogs Back. The square tower dates from Norman times and the clock from 1688. In 1929 a tiny cell was discovered in the north wall which would have been home to an "Anchorite" or hermit who would have lived there voluntarily, from the date of incarceration until death, being fed via a small gap and eventually buried (often underneath the cell itself). In the same year the Sundial was also found, having been hidden for many centuries. It

፟

shows time in relation to church services. The two-storey chancel is extremely rare and the second altar was probably made by passing pilgrims, as was the cubic painting on the walls. There are "graffiti" too: a Norman knight in the chancel arch. The stained glass trefoil window in the lower chapel also dates from the 1200s.

- Continue along the road passing White Hart Cottage (on the right). Soon after, on the right, is a small parking area and a hut. This is Puck's Oak Barn and, behind it, the Orchard, another secret of this area. This traditional orchard was restored by volunteers of the McAlmont Trust and is managed by Surrey Wildlife Trust. Pathways have been cut to give you a little circular walk through the grounds which are permanently open to the public. Next on your right is the (2022: closed) Harrow pub which re-launched itself (April 2011) as a Thai experience pub and now has an unclear future. On reaching a side road on the left called Spiceall, go straight across the grass, veering a fraction away from the main road and aiming just to the right of the modern houses. You come out to a lane.
- Keep **left** on the lane and, in only 50m, turn **right** on a marked footpath. After a short distance in the woods, keep ahead across the tarmac in front of a house and continue on a narrow path through trees. Cross the drive to *Poplar Cottage* and continue straight ahead through more woodland. *This area is heavily infested with himalayan balsam (known as the "pink peril" by the "balsam bashers") so please be careful not to pick up any of the seeds from the exploding pods on your shoes or clothing. The path goes over a plank bridge and soon comes out to the lane opposite <i>The Withies* where the walk began.



By car: from the A3, 5 km=3 miles south of Guildford, take the exit signposted *B3000 Godalming, Farnham*. Follow signs for Compton till you pass the sign for the village. (The Watts Gallery – alternative starting point – is signed almost immediately down a lane on the left. The overflow car park is on the left just before the Gallery.) Continue through the village, eventually passing a green with new houses on the left. The *Withies Inn* is signed down a lane on the left ½ km (a third of a mile) further.

By bus/train: bus 46 from Guildford, not Sunday. Check the timetables.

fancy more free walks? www.fancyfreewalks.org