

ancy Free Walks point your feet

on a new path

Chiddingfold and Northchapel

Distance: 20 km=121/2 miles

Region: Surrey, West Sussex

Author: Schwebefuss

easy-to-moderate walking Date written: 23-jul-2012 Last update: 16-aug-2023

Refreshments: Chiddingfold, Northchapel

Map: Explorer 133 (Haslemere) but the maps in this guide should be sufficient Problems, changes? We depend on your feedback: feedback@fancyfreewalks.org

Public rights are restricted to printing, copying or distributing this document exactly as seen here, complete and without any cutting or editing. See Principles on main webpage.

Villages, meadows, woodland, views

In Brief

This is a perfect circular country walk, evenly divided between Surrey and West Sussex. This border land is famous for its beauty and tranquillity, and this walk has added excitement from the lower slopes of Blackdown.

The walk has a village in Surrey and in West Sussex at each extreme, so ramblers from two counties can begin the walk in either village and tour both counties to decide which is more beautiful. The walk begins in the charming village of Chiddingfold Surrey, www.w3w.co/parrot.farm.devoured, postcode GU8 4TU, with its two pubs, tea room and the Chiddingfold Butcher, celebrated for his amazing sausages. Walkers from Sussex can begin in the equally delightful village of Northchapel, postcode GU28 9HZ. www.w3w.co/crockery.describes.flood, beginning and ending the walk at Leg 3 with a choice of lunch stops in Chiddingfold. If starting in Chiddingfold, park alongside the Green. If starting in Northchapel park in Pipers Lane (just off the main road, east, at the north side, by the village green). For more details, see at the end of this text (\rightarrow Getting There).



There **are** some nettles on this walk, so shorts are *not* advisable, unless you have attachable leggings or slipons. The walk was planned during the wet summer of 2012 when boots were essential. In view of the distance, boots are always recommended. Your dog can come too *if he is small*: not all stiles have a gap or a dog gate.



www.fancyfreewalks.org

The Walk

1

The Chiddingfold Super Monster begins here.

Leg 1: Chiddingfold to Shillinglee 4 km= 2½ miles

1

2

✓ Chiddingfold

Surre

Go along the side of the Green towards the church and the Crown Inn. Just before the inn, go left through a passage, re-joining the road by a butcher's shop and continuing past the Swan Inn, crossing a bridge over the Anstead Brook and ignoring a side road, *Turner's Head*. At a fingerpost after the last house, turn left on a signed footpath (often overgrown and easy to miss!). This narrow path runs between fences, by a field, through a kissing-gate and along the right-hand side of a meadow. Ignore a post with a yellow marker and keep straight on*, veering right in the corner to go through a kissing-gate. (*The official footpath goes right up steps and left beside a fence, but this way is awkward.) Your path leads uphill through a bluebell wood and turns **right** over a stile* into a sheep meadow. (*It is easier to stay in the wood on an unofficial path near the edge of the meadow, turning left at the end, thus avoiding two awkward stiles, skipping to the next section.) Turn left along the edge of the meadow. Go over a stile in the first corner (don't miss!) onto a woodland path in the Highbeech Plantation.

2 Go carefully down the slope ahead, aided by steps, and past a pond on your right. The path takes you over a stream, up and along a grassy path by a fence and a large pasture. The path elbows left by a gate and finally bends **right** to go over a stile [Jul 2020: NB: lower step broken: be very careful!]. Turn **left** on the grass beside the driveway coming from *Old Pickhurst* and, at a T-junction, turn **right** on a road, immediately avoiding a road junction on your left.

3 After 150m, go **left** over a stile into a small green meadow. Your path runs close to a wire fence on your left before veering away right and turning **right** in 80m over a small bridge and a stile into a sheep pasture. Cross the pasture aiming for the right-hand edge of a line of trees on the other side. Once there, go through a metal gate, or over a stile, and continue uphill next to a fence on your right. In the far corner, crossing some planks over a damp patch, go through a metal kissing-gate and cross the centre of the next sheep meadow, aiming well to the right of a large cream-and-red house visible ahead, adjoining some long buildings (actually racing stables). Cross a ditch by a flat bridge, go over a stile next to a large metal gate to a road and turn **left** on it.

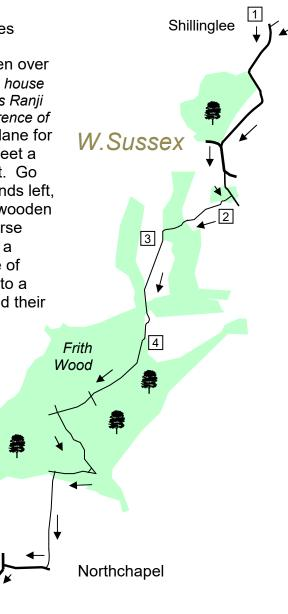
4 In 40m ignore a fingerpost on your right next to a ditch. (This used to be the route, until in 2022 the planks over the spring vanished and the vegetation grew wild.) Continue a further 150m to the corner of some woodland and turn right on a wide gravel drive marked as a footpath. At the end go through a (usually open) wooden gate and keep straight ahead across the grass, straight past a marker post, to a duck pond. Turn **right** here and go straight over a stile in a wooden fence onto the large horse exercise area belonging to Robins Farm Racing Stables. Cross over both gallops, watching out for horses and riders, shifting a bit to the right to avoid the guard rails. Now aim straight ahead to the left-hand side of a hedge of a crop field, going over a dirt track and a small ditch. Keep close to the hedge along the right-hand edge of the field. In 130m you pass a signpost. Continue as before for a further 100m to the corner of the field where you meet woodland and a wide farm track. Go right here through a wide gap and immediately **left** along the edge of the grass, with the woodland on your left. In 15m, ignore the first yellow arrow on your left (almost hidden in bracken) and continue to the far corner.

5 In the corner, go up over a 3-plank bridge and take a path straight ahead, gently uphill through a bluebell wood, Surrey Copse. Soon your path crosses an open strip under wires. At the top, veer **left** at a yellow arrow immediately reaching a fingerpost (hidden in trees on your left). Keep **left** to go over a stile or through a metal gate into a small meadow. Keep right across the meadow, with farm buildings on your right, go through two wooden gates and turn **right** to reach a tarmac lane. *You have made a brief acquaintance with the Sussex Border Path.* Turn **left** on the lane, Plaistow Road, avoiding the footpath ahead. Welcome to West Sussex !

Leg 2: Shillinglee to Northchapel 41/2 km=3 miles

As you proceed, *Shillinglee Park House* can be seen over on your left. *Shillinglee Park House is a late-Georgian house with a fascinating history involving the famous cricketers Ranji (Maharajah of Nawanagar) and W. G. Grace, plus Lawrence of Arabia and the future King Faisal of Iraq.* Stay on the lane for another 700m as it bends left and right, until you meet a major road (Shillinglee Road) coming from the right. Go straight ahead past *St Mellion.* Where the road bends left, leave it to go straight ahead on a drive by a rough wooden sign for *Park Mill Farm*, soon darkened by small horse chestnuts. After 60m under the trees, turn **right** at a fingerpost over a stile on a path through an avenue of small trees. Your path takes you **left** over a stile into a large sloping pasture, possibly grazed by mares and their foals.

2 Turn **right** in the pasture and keep a straight line along the contour, in the direction of the fingerpost, with the sloping grass on your left, heading for a big wood ahead. You pass to the right of an oak, near a dead tree (which may disappear). After the oak, veer a fraction right and head for a stile in the tree line which may be almost hidden in bracken. (As a guide, the wood is made up of conifers on the *right* and broadleaf on the *left*: the stile is at the division between them.) The stile leads to a wide forest path between those conifers and broadleaves. The path immediately narrows and you pass the smallest fingerpost that you are ever likely to encounter. Continue as directed, soon arriving in the open again.



3 A 2-arm fingerpost points you **left** onto a lovely grassy path, continuing along the left-hand side of a meadow (at the time of writing of waving grass). This area has been used to race cars and you will soon pass an abandoned Mazda sports car on your left and a fingerpost on your right. Your path veers to the far right-hand corner and goes through a wide gap in the trees. Go over a concrete bridge and turn **right** up the side of a meadow. The path bends right at a yellow arrow into a holly wood where you may run into some mud. This is Frith Wood.

Þ

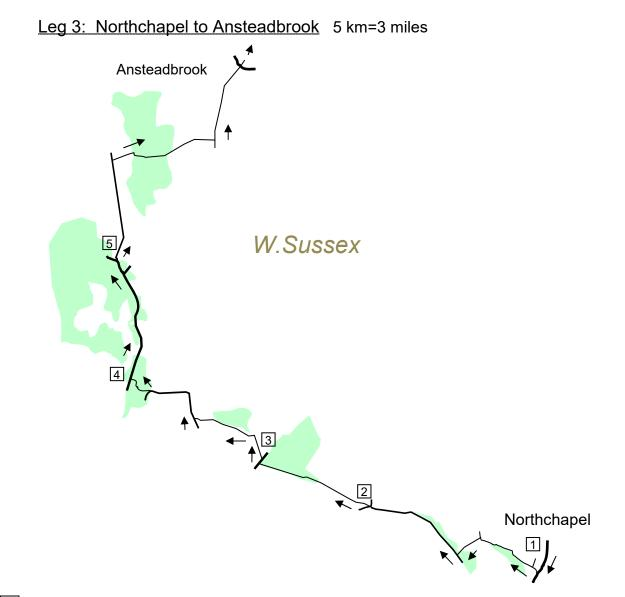
4 Keep straight ahead on a wide path through the wood, avoiding all paths off, passing a 2-way fingerpost. In about 400m, you reach a 4-way fingerpost. Keep ahead until you reach a second 4-way fingerpost, after another 300m. Turn sharp **left** here and follow the path for about 400m, sometimes uphill, ignoring all paths off. Just after the path levels out, you will reach a fingerpost. A metal gate and another fingerpost are viewable about 20m ahead of you. Turn very sharp **right** here. Continue straight ahead for around 220m and then take a wide **left** fork, avoiding the downhill path ahead. The path comes out of the wood and runs along the right-hand side of a crop field, followed by another, with great views of the South

1

Downs ahead. At the bottom, continue on a track to a road and turn **right** into Northchapel. The *Deepwell Inn* at the crossroads is no more, but **left** on the main road takes you quickly, on the right, to the *Half Moon*, a 15th-century coaching inn, also a hotel, with an amazing collection of pots and pans above the inglenook (and some good food and drink, including Northchapel sausages).



This part of the Chiddingfold Super Monster ends here.



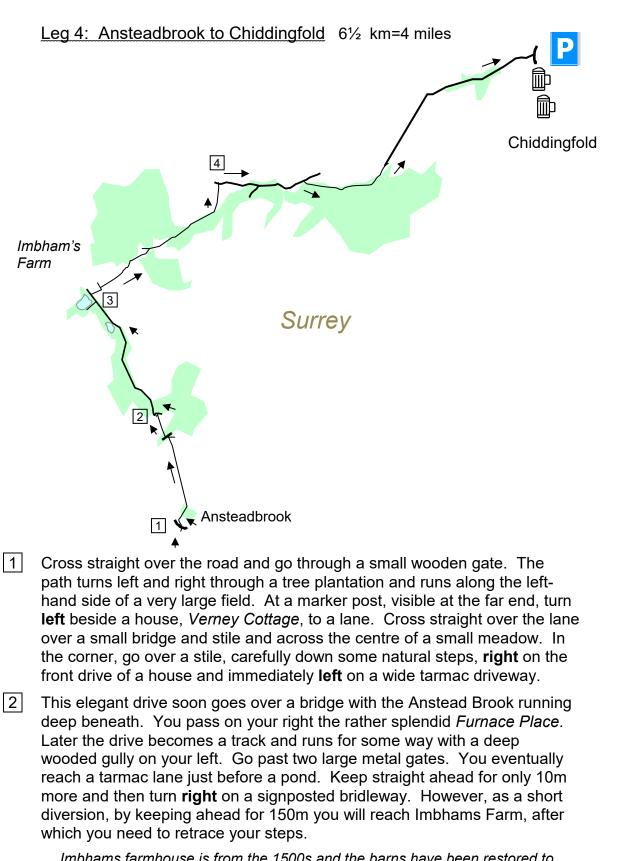
1 After possible refreshment, leaving the *Half Moon*, turn **left** on the main road and turn **left** on signposted footpath in just 50m. (If you did not visit the pub, this is on the **right**, 50m before the pub.) Follow the path through two barriers and ignore a path on the right, continuing ahead along the left-hand side of a crop field. As you reach the corner, the edge begins to bend round to the right. Turn **left** here at a marker post on a path between fields, soon going over a stream. Turn **right** now at a T-junction by a signpost onto a bridleway. Avoid a track right through the trees and stay beside the field on your left. You have fine views of Blackdown, the highest hill in Sussex (see the other walks in this series *Blackdown* and *Hindhead and Blackdown*). Eventually you reach an old barn by a house at Upper Diddlesford Farm.

2 Keep **left** into the farmyard and veer **right** in the direction of the yellow arrows. Go over a stile or through a metal gate and along the right-hand side of a hay field. As you meet a copse that penetrates the field edge, keep ahead over a stile (easily missed) into woodland of Wateredge Copse. Soon the path goes over a stile and crosses a track, immediately going over another stile. The path soon turns right over a bridge. Turn **left** as directed by a marker post, so that the stream is now on your left. You emerge at a lane opposite *Jobson's Cottage*. Turn **right** on the lane.

3 In just a couple of metres, go **left** over a stile into a high pasture. Keep **left** over the brow of the slope and, just over 100m from the stile, find a metal farm gate on the left. Go **left** through the gate and continue ahead along the right-hand side of the next big pasture. At the far side, go over a stile to a tarmac drive, nicely lined with trees on the left. Turn **right** onto the drive, and, after around 100m where it bends left, turn **right** over a stile or through a large wooden gate. Turn **left** and follow the path that runs parallel to the drive on the other side of a hedge. Continue ahead over a stile into a wood, part of Roundhurst Common. Go uphill, fairly steeply, through this ferny wood, to emerge at a lane by a National Trust sign. Turn **right** on the lane.

4 This lane is in fact Tennyson's Lane that could take you all the way to Haslemere and serves as the jumping off point for several of our walks. Immediately ignore a signpost left by a National Trust sign. (This would take you to the top of Blackdown on the Sussex Border Path.) Continue along the lane, passing *Upper Roundhurst House*. At a road junction, keep ahead, avoiding the road right downhill. After a further short stretch uphill and a left curve, turn **right** at the entrance to *Barfold*.

5 Veer **left-right** on a wide track. After 500m, go **right** at a signpost through a wooden swing-gate on a footpath across the field. On the other side, go through a wooden swing-gate and across a cinder drive (which is private and leads to a polo club). Continue straight ahead, aiming for a clearly visible new marker post. Follow the path fairly steeply downhill through woodland. Welcome to Surrey! At the bottom, go through a gate and continue along the left-hand side of a meadow, over a narrow stile and similarly by the next meadow. At the far corner, go over a stile and turn **left** on a path that runs through a strip of woodland for 300m, passing another meadow on you left. Go over a stile, or through the gate beside it, to continue on a driveway leading out to the road at Ansteadbrook.



Imbhams farmhouse is from the 1500s and the barns have been restored to close to their original state on their raised stone stalks. This area was a centre of the iron industry at that time, the two artificial ponds providing the power. They often invite visitors and have animals, such as donkeys, on display.



The final part of the Chiddingfold Super Monster begins here.

The path runs along the left-hand side of a field and then goes **left** through a gap into another field. Avoid the bridleway that runs straight ahead across the field and turn **right** on a footpath along the right-hand side of the *www.fancyfreewalks.org*

field. Soon you enter birch and bracken that announce the start of Frillinghurst Wood. In summer several different butterfly species may also be seen. The path goes deeper into the wood, through a clearing with bracken and back into the depths. At a junction by a 2-way fingerpost your route turns half **right**. You may encounter some mud at this point, caused by the springs that abound here: it will soon clear. On reaching a stream, go over a long bridge and continue uphill. At a marker post, avoid a path left, go through a kissing-gate into a meadow and avoid a footpath on the right, continuing along the right-hand side of the meadow. The path veers away from the edge to a go through a kissing-gate in a fence. Cross the next meadow and, at the other side, go through a metal gate or over a stile and turn **right** on a tarmac track in a farmyard.

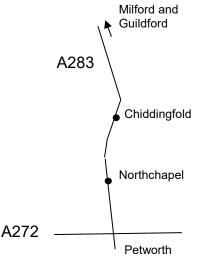
4 Stay on the main track through the farm and a hamlet. At a junction, a major lane joins you from the right. You pass through more woods and pass a house *Dell Farm*. Ignore a footpath left and stay on the lane until you pass a red tile-hung house *Furzfield* with a sculpted hedge on the right. Just after, take a bridleway on the **right**. The path runs alongside a field, re-enters woodland and eventually joins a tarmac driveway coming in from the left. This lane passes houses on both sides in the hamlet of Upper Sydenhurst. Keep straight on along this very quiet cul-de-sac lane passing several footpaths on the left. In one more km, the lane reaches the main road in Chiddingfold. Turn **left** and cross the road to the *Crown Inn* and the Green where the walk began.



The Chiddingfold Super Monster ends here. Bravo!

Getting there

By car: both villages are on the A283 Milford-Petworth road. If coming from the London area, turn off after Guildford through Milford and take the A283 south. Sussex-dwellers should aim for Petworth and go north on the A283 to Northchapel.



By bus/train: there are several bus routes to both Chiddingfold and Northchapel from Haslemere station but they run on odd days. The best idea is to check the web for the latest options.

fancy *more* free walks? www.fancyfreewalks.org www.fancyfreewalks.org